HCC Site 202

100 Pacific Jersey City, NJ 07305

Inquiry Number: 3283792.1 March 23, 2012

Certified Sanborn® Map Report



440 Wheelers Farms Road Milford, CT 06461 800.352.0050 www.edrnet.com

Certified Sanborn® Map Report

Site Name: HCC Site 202 100 Pacific Jersey City, NJ 07305	Client Name: AECOM 100 Red School House Road Chestnut Ridge, NY 10977	EDR [®] Environmental Data Resources Inc
EDR Inquiry # 3283792.1	Contact: Alfred Lopilato	

The complete Sanborn Library collection has been searched by EDR, and fire insurance maps covering the target property location provided by AECOM were identified for the years listed below. The certified Sanborn Library search results in this report can be authenticated by visiting www.edrnet.com/sanborn and entering the certification number. Only Environmental Data Resources Inc. (EDR) is authorized to grant rights for commercial reproduction of maps by Sanborn Library LLC, the copyright holder for the collection.

Certified Sanborn Results:

Site Name: Address: City, State, Zip: Cross Street:	HCC Site 202 100 Pacific Jersey City, NJ 07305
P.O. #	NA
Project:	NA
Certification #	43C0-443E-A9B6

Maps Provided:

2006	1995	1912
2005	1994	1898
2003	1991	
2002	1988	
2001	1979	
1999	1950	



3/23/12

Sanborn® Library search results Certification # 43C0-443E-A9B6

The Sanborn Library includes more than 1.2 million Sanborn fire insurance maps, which track historical property usage in approximately 12,000 American cities and towns. Collections searched:

Library of Congress
University Publications of America
EDR Private Collection

The Sanborn Library LLC Since 1866™

Limited Permission To Make Copies

AECOM (the client) is permitted to make up to THREE photocopies of this Sanborn Map transmittal and each fire insurance map accompanying this report solely for the limited use of its customer. No one other than the client is authorized to make copies. Upon request made directly to an EDR Account Executive, the client may be permitted to make a limited number of additional photocopies. This permission is conditioned upon compliance by the client, its customer and their agents with EDR's copyright policy; a copy of which is available upon request.

Disclaimer - Copyright and Trademark notice

This Report contains certain information obtained from a variety of public and other sources reasonably available to Environmental Data Resources, Inc. It cannot be concluded from this Report that coverage information for the target and surrounding properties does not exist from other sources. NO WARRANTY EXPRESSED OR IMPLIED, IS MADE WHATSOEVER IN CONNECTION WITH THIS REPORT. ENVIRONMENTAL DATA RESOURCES, INC. SPECIFICALLY DISCLAIMS THE MAKING OF ANY SUCH WARRANTIES, INCLUDING WITHOUT LIMITATION, MERCHANTABILITY OR FITNESS FOR A PARTICULAR USE OR PURPOSE. ALL RISK IS ASSUMED BY THE USER. IN NO EVENT SHALL ENVIRONMENTAL DATA RESOURCES, INC. BE LIABLE TO ANYONE, WHETHER ARISING OUT OF ERRORS OR OMISSIONS, NEGLIGENCE, ACCIDENT OR ANY OTHER CAUSE, FOR ANY LOSS OF DAMAGE, INCLUDING, WITHOUT LIMITATION, SPECIAL, INCIDENTAL CONSEQUENTIAL, OR EXEMPLARY DAMAGES. ANY LIABILITY ON THE PART OF ENVIRONMENTAL DATA RESOURCES, INC. IS STRICTLY LIMITED TO A REFUND OF THE AMOUNT PAID FOR THIS REPORT. Purchaser accepts this Report "AS IS". Any analyses, estimates, ratings, environmental risk for any property. Only a Phase I Environmental Site Assessment performed by an environmental professional can provide information regarding the environmental risk for any property. Additionally, the information provided in this Report is not to be construed as legal advice.

Copyright 2012 by Environmental Data Resources, Inc. All rights reserved. Reproduction in any media or format, in whole or in part, of any report or map of Environmental Data Resources, Inc., or its affiliates, is prohibited without prior written permission.

EDR and its logos (including Sanborn and Sanborn Map) are trademarks of Environmental Data Resources, Inc. or its affiliates. All other trademarks used herein are the property of their respective owners.

Sanborn Sheet Thumbnails

This Certified Sanborn Map Report is based upon the following Sanborn Fire Insurance map sheets.



2006 Source Sheets



Volume 9, Sheet 81



83

Volume 9, Sheet 83

Volume 9, Sheet 83



88

Volume 9, Sheet 84

Volume 9, Sheet 84

Volume 9, Sheet 88

Volume 9, Sheet 88



88





Volume 9, Sheet 81

2003 Source Sheets



Volume 9, Sheet 81

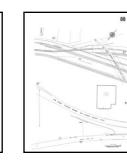
2002 Source Sheets



Volume 9, Sheet 81

Volume 9, Sheet 83

Volume 9, Sheet 84



Volume 9, Sheet 88



Volume 9, Sheet 88

2001 Source Sheets









Volume 9, Sheet 84

Volume 9, Sheet 88

Volume 9, Sheet 81



Volume 9, Sheet 81



Volume 9, Sheet 83

84

Volume 9, Sheet 84

Volume 9, Sheet 88



1995 Source Sheets

Volume 9, Sheet 83



Volume 9, Sheet 84

Volume 9, Sheet 88



Volume 9, Sheet 88



Volume 9, Sheet 81

1994 Source Sheets



Volume 9, Sheet 81

Volume 9, Sheet 83



Volume 9, Sheet 84









Volume 9, Sheet 88





Volume 9, Sheet 81

Volume 9, Sheet 83




Volume 9, Sheet 84

Volume 9, Sheet 88



Volume 9, Sheet 81





Volume 9, Sheet 84



Volume 9, Sheet 88

1988 Source Sheets









Volume 9, Sheet 88

1979 Source Sheets









Volume

Volume 9, Sheet 81

Volume 9, Sheet 83

Volume 9, Sheet 84

Volume 9, Sheet 88




Volume 9, Sheet 81







Volume 9, Sheet 88







Volume 9, Sheet 84



Volume 9, Sheet 88

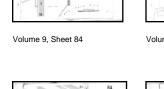
1898 Source Sheets

Volume 9, Sheet 81



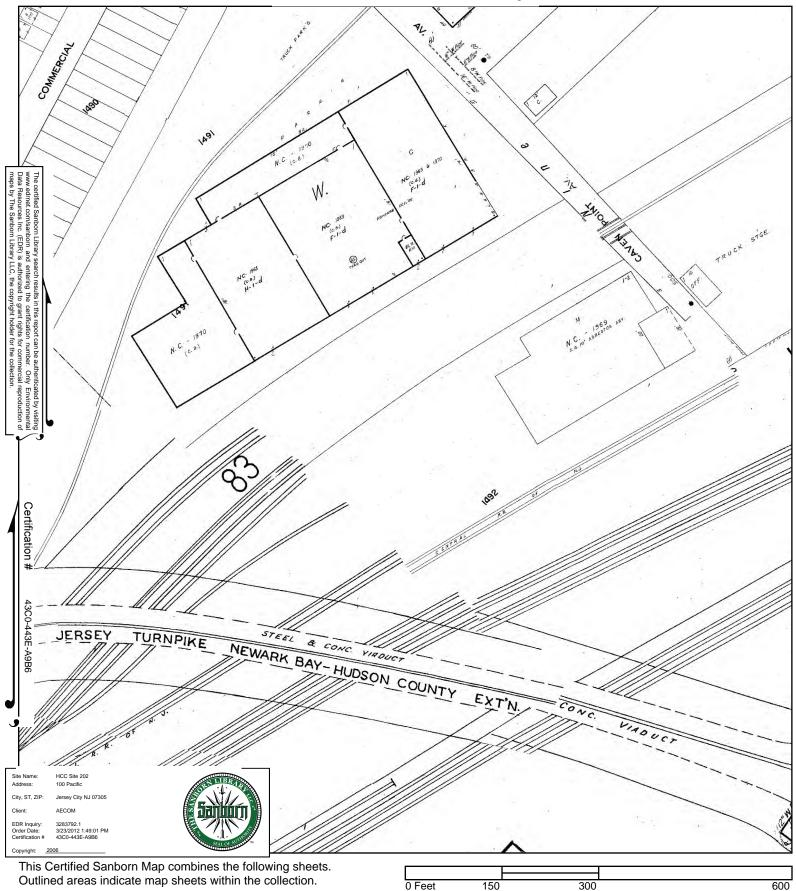


Volume 9, Sheet 77







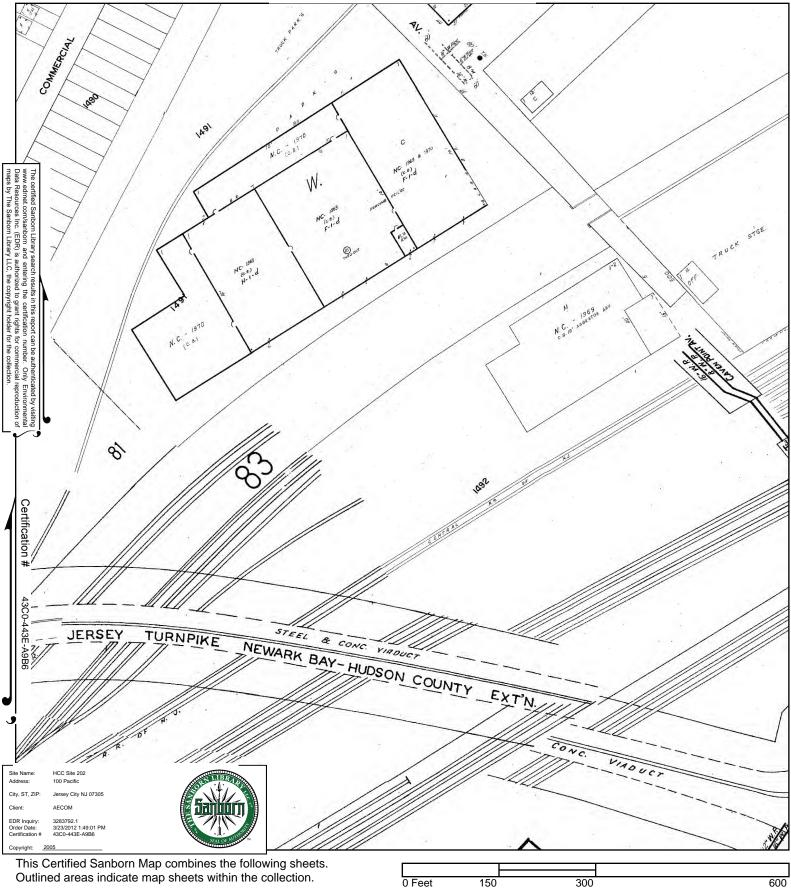




Volume 9, Sheet 81 Volume 9, Sheet 83 Volume 9, Sheet 84 Volume 9, Sheet 88

83

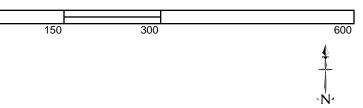


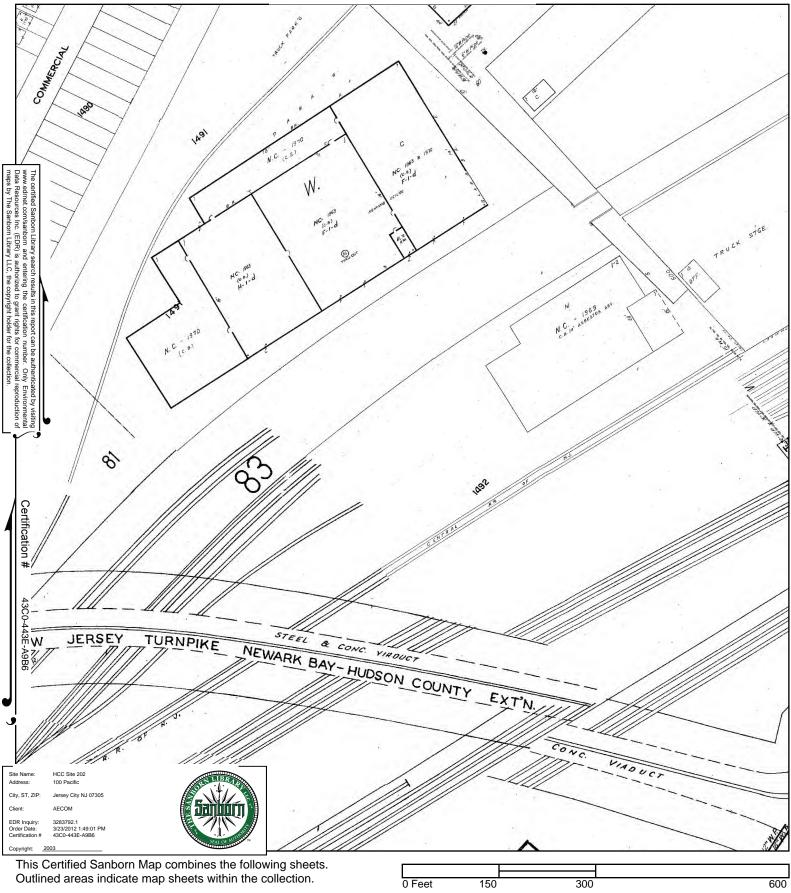






Volume 9, Sheet 81 Volume 9, Sheet 83 Volume 9, Sheet 84 Volume 9, Sheet 88

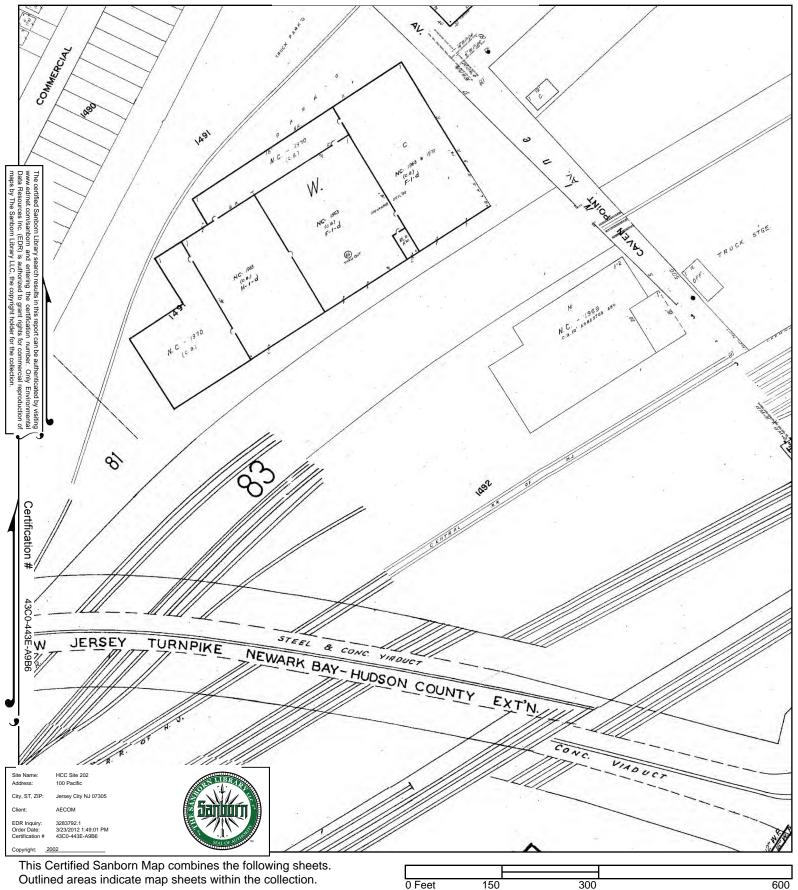








Volume 9, Sheet 81 Volume 9, Sheet 83 Volume 9, Sheet 88

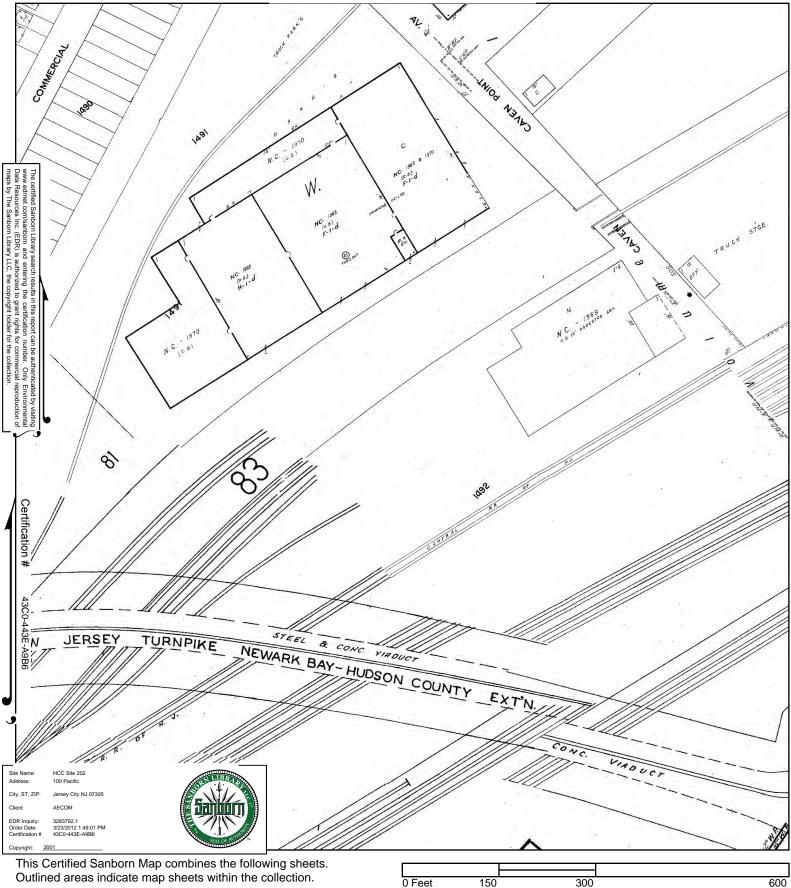






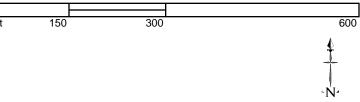


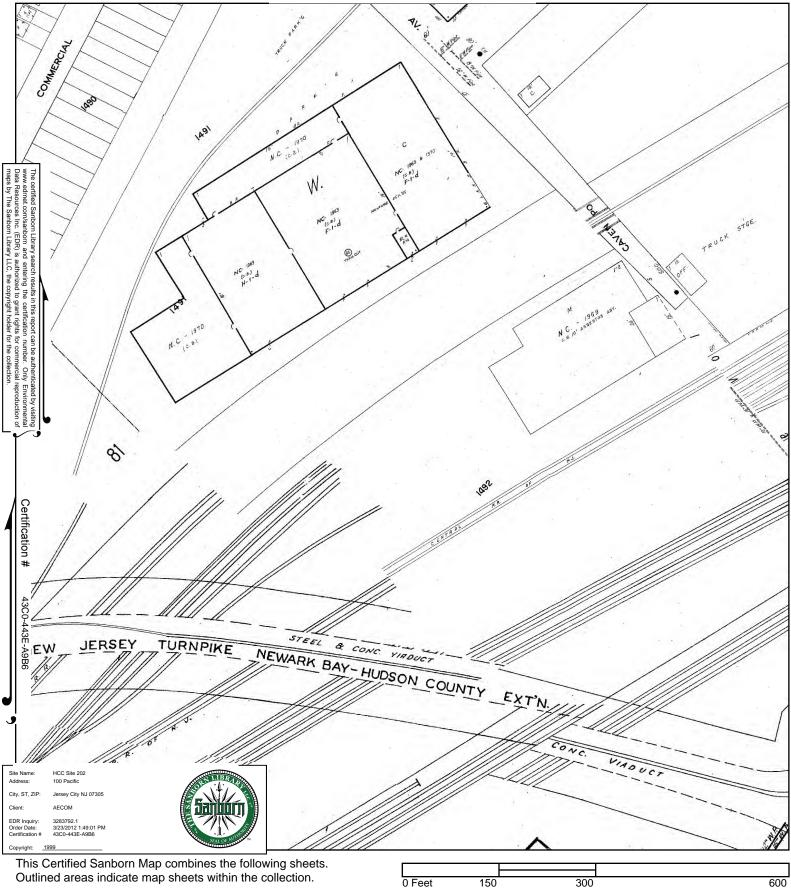







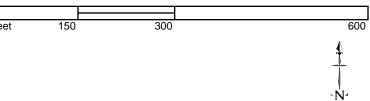
Volume 9, Sheet 81 Volume 9, Sheet 83 Volume 9, Sheet 84 Volume 9, Sheet 88

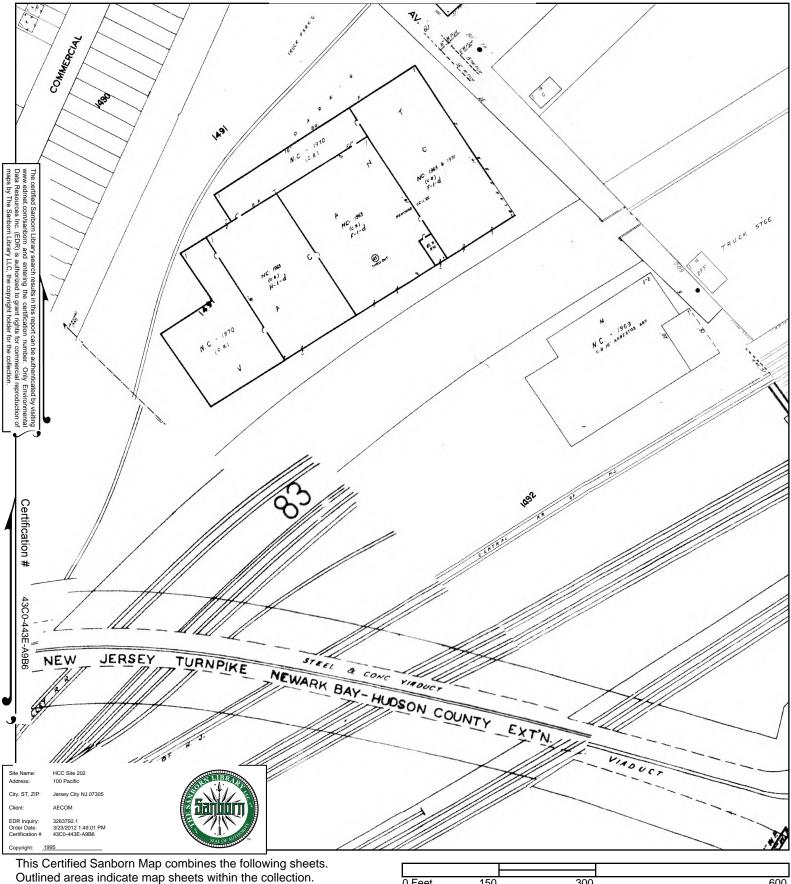










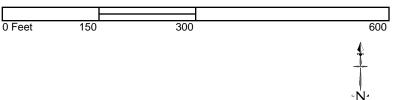


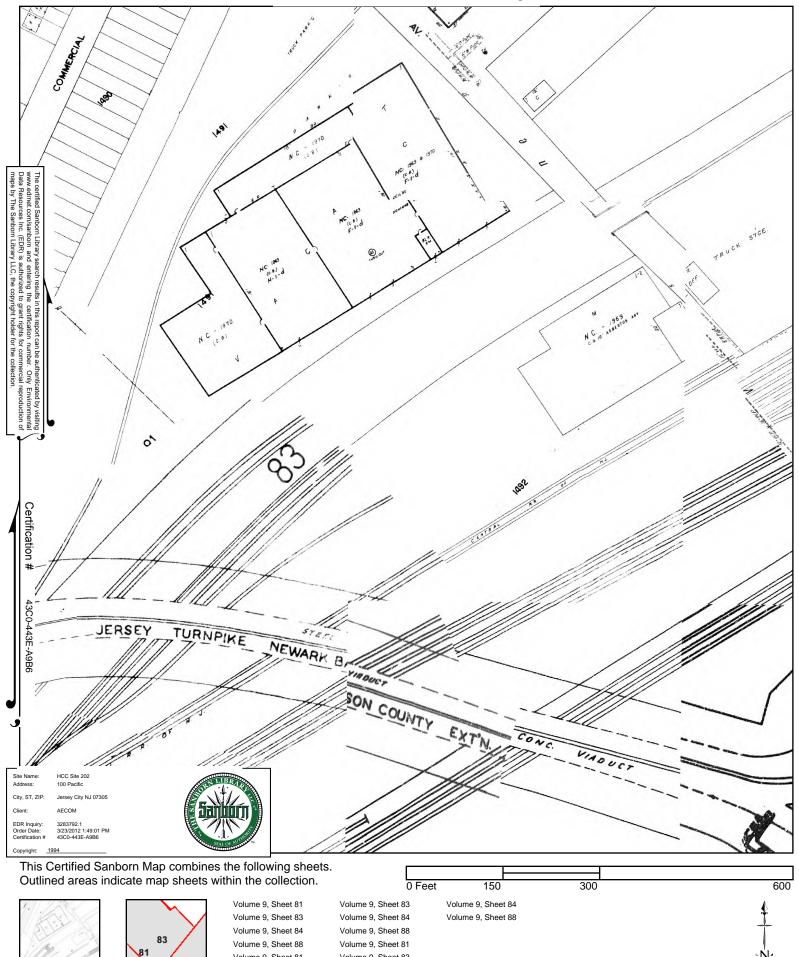


Volume 9, Sheet 81 Volume 9, Sheet 83 Volume 9, Sheet 84 Volume 9, Sheet 88

83

81

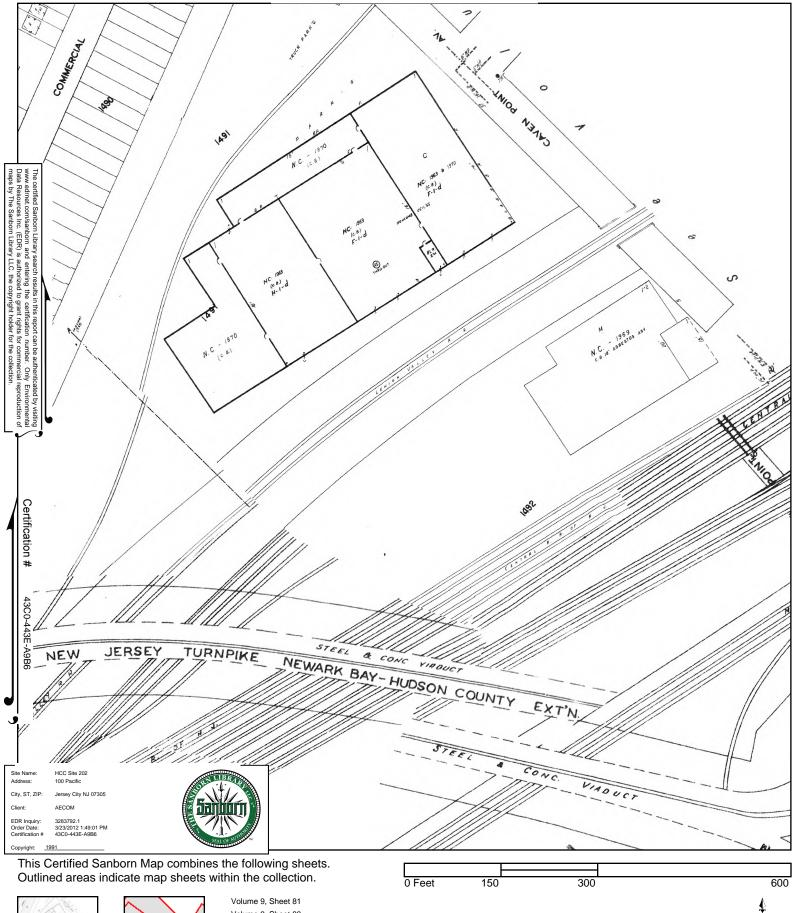





Volume 9, Sheet 81

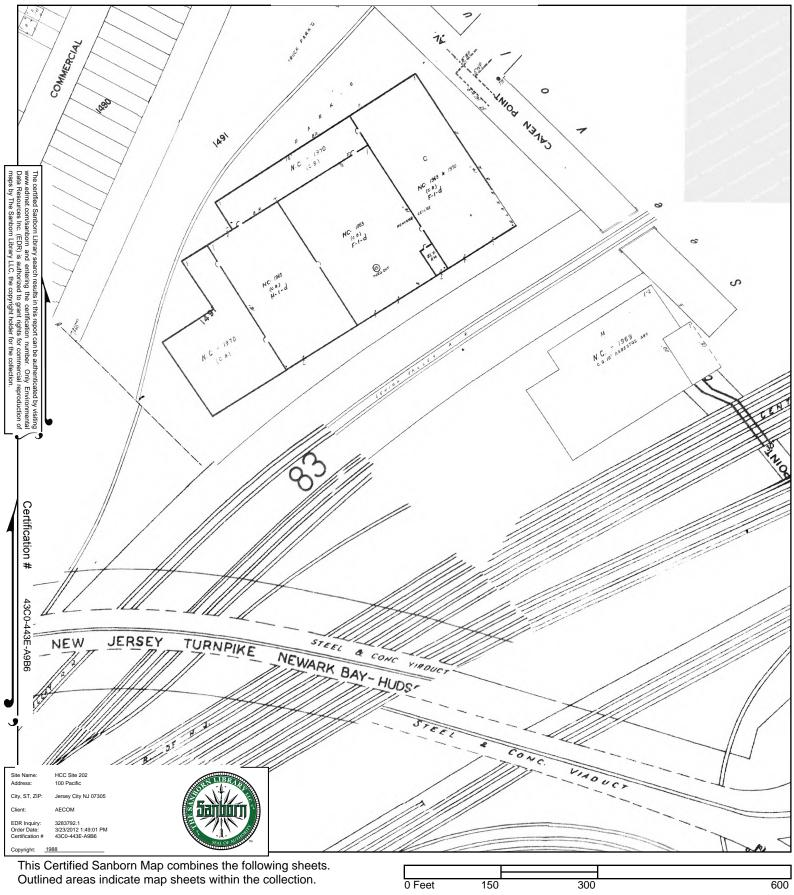
84

88





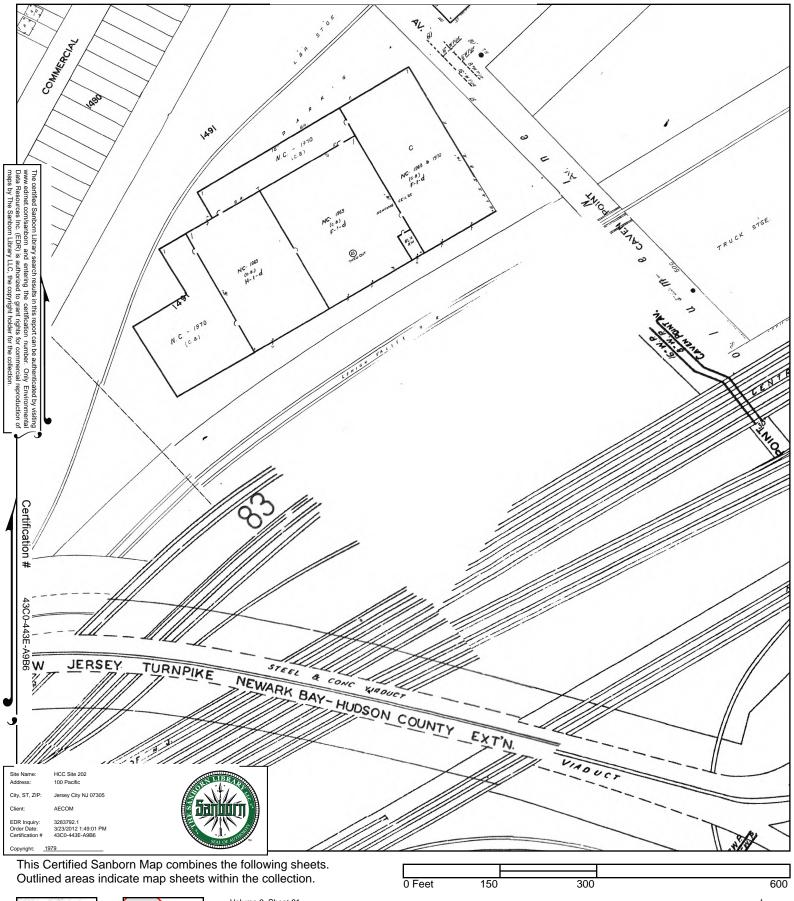








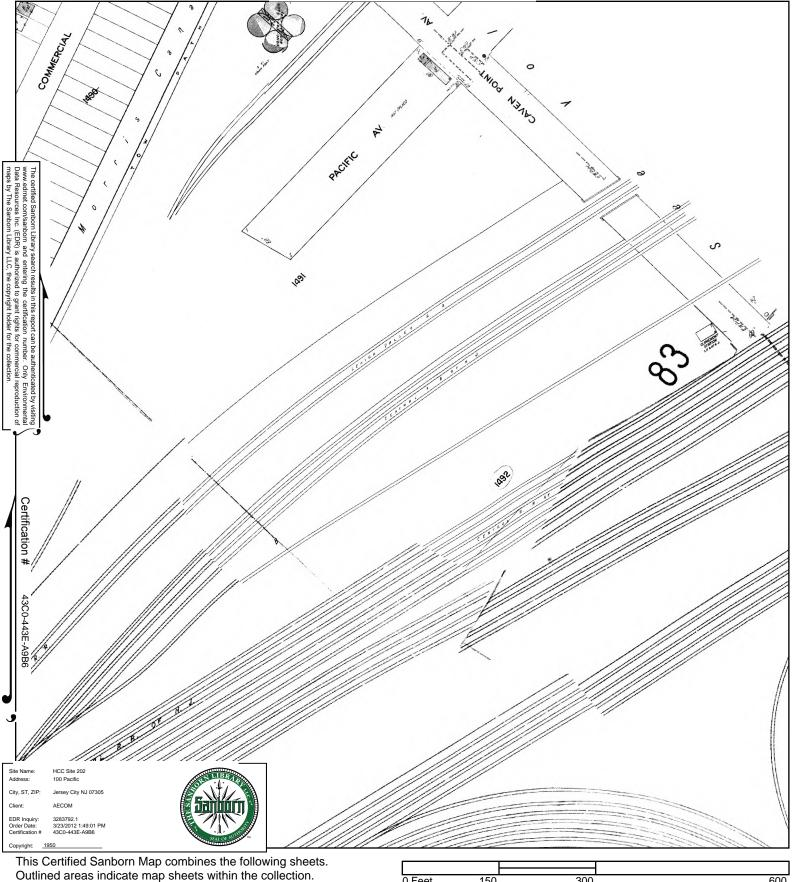








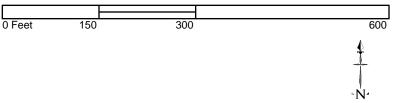
Volume 9, Sheet 81 Volume 9, Sheet 83 Volume 9, Sheet 84 Volume 9, Sheet 88

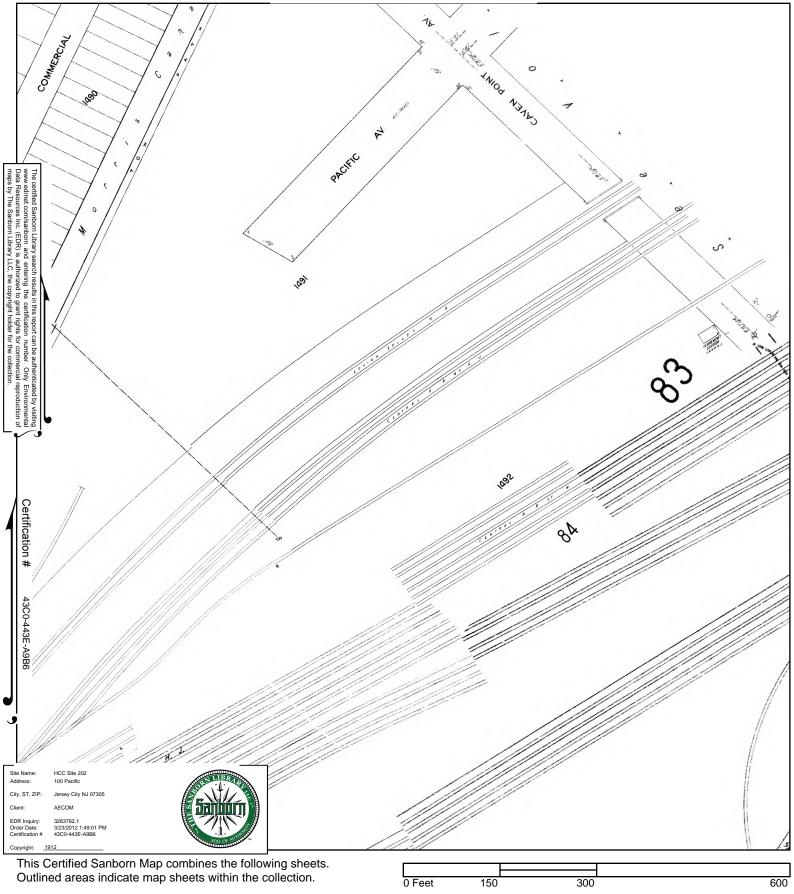






Volume 9, Sheet 81 Volume 9, Sheet 83 Volume 9, Sheet 84 Volume 9, Sheet 88

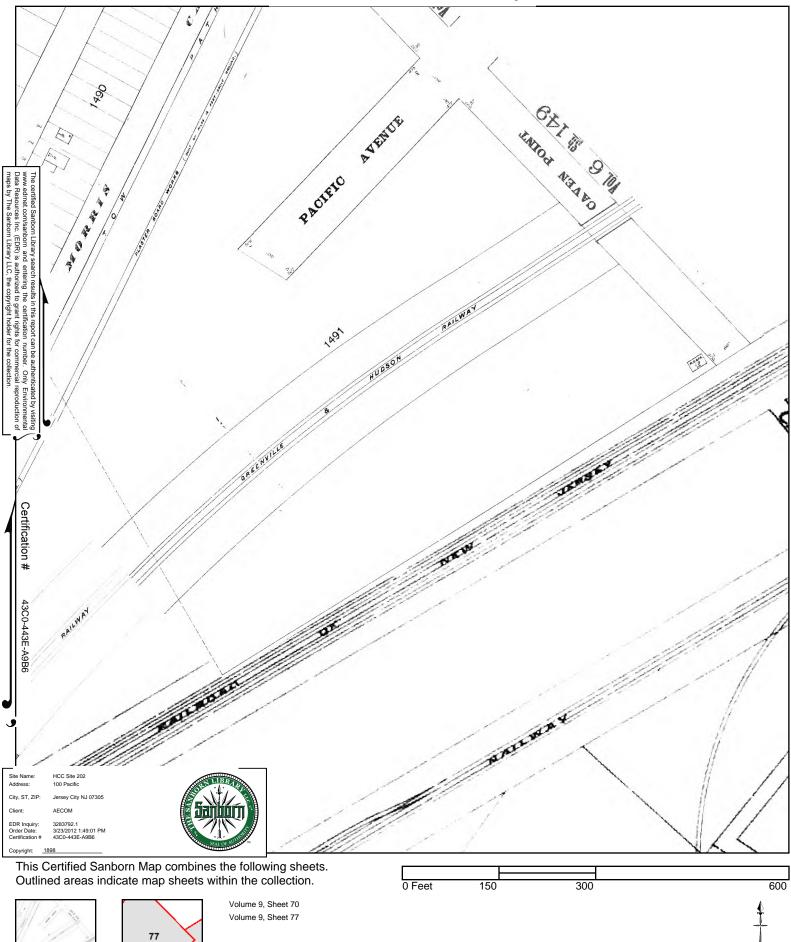












'n