Final Remedial Action Work Plan for Current Use of Forrest Street and Forrest Street Properties (Soil) Garfield Avenue Group
PPG, Jersey City, New Jersey

Appendix B

Sanborn Maps

Site 114

900 Garfield Ave. Jersey City, NJ 07305

Inquiry Number: 2678557.3

January 18, 2010

Certified Sanborn® Map Report



Certified Sanborn® Map Report

1/18/10

Site Name: Client Name:

Site 114 AECOM

900 Garfield Ave. 30 Knightsbridge Road Jersey City, NJ 07305 Piscataway, NJ 08854

EDR Inquiry # 2678557.3 Contact: Christine Basinski



The complete Sanborn Library collection has been searched by EDR, and fire insurance maps covering the target property location provided by AECOM were identified for the years listed below. The certified Sanborn Library search results in this report can be authenticated by visiting www.edrnet.com/sanborn and entering the certification number. Only Environmental Data Resources Inc. (EDR) is authorized to grant rights for commercial reproduction of maps by Sanborn Library LLC, the copyright holder for the collection.

Certified Sanborn Results:

Site Name: Site 114

Address: 900 Garfield Ave. City, State, Zip: Jersey City, NJ 07305

Cross Street:

P.O. # 60137548.4041

Project: PPG

Certification # 25F6-4F63-ACCF

Maps Provided:

2006	1995	1951
2005	1994	1911
2003	1993	1896
2002	1990	
2001	1989	
1999	1979	



Sanborn® Library search results Certification # 25F6-4F63-ACCF

The Sanborn Library includes more than 1.2 million Sanborn fire insurance maps, which track historical property usage in approximately 12,000 American cities and towns. Collections searched:

Library of Congress

University Publications of America

▼ EDR Private Collection

Limited Permission To Make Copies

AECOM (the client) is permitted to make up to THREE photocopies of this Sanborn Map transmittal and each fire insurance map accompanying this report solely for the limited use of its customer. No one other than the client is authorized to make copies. Upon request made directly to an EDR Account Executive, the client may be permitted to make a limited number of additional photocopies. This permission is conditioned upon compliance by the client, its customer and their agents with EDR's copyright policy; a copy of which is available upon request.

Disclaimer - Copyright and Trademark notice

This Report contains certain information obtained from a variety of public and other sources reasonably available to Environmental Data Resources, Inc. It cannot be concluded from this Report that coverage information for the target and surrounding properties does not exist from other sources. NO WARRANTY EXPRESSED OR IMPLIED, IS MADE WHATSOEVER IN CONNECTION WITH THIS REPORT. ENVIRONMENTAL DATA RESOURCES, INC. SPECIFICALLY DISCLAIMS THE MAKING OF ANY SUCH WARRANTIES, INCLUDING WITHOUT LIMITATION, MERCHANTABILITY OR FITNESS FOR A PARTICULAR USE OR PURPOSE. ALL RISK IS ASSUMED BY THE USER. IN NO EVENT SHALL ENVIRONMENTAL DATA RESOURCES, INC. BE LIABLE TO ANYONE, WHETHER ARISING OUT OF ERRORS OR OMISSIONS, NEGLIGENCE, ACCIDENT OR ANY OTHER CAUSE, FOR ANY LOSS OF DAMAGE, INCLUDING, WITHOUT LIMITATION, SPECIAL, INCIDENTAL CONSEQUENTIAL, OR EXEMPLARY DAMAGES. ANY LIABILITY ON THE PART OF ENVIRONMENTAL DATA RESOURCES, INC. IS STRICTLY LIMITED TO A REFUND OF THE AMOUNT PAID FOR THIS REPORT. Purchaser accepts this Report "AS IS". Any analyses, estimates, ratings, environmental risk levels or risk codes provided in this Report are provided for illustrative purposes only, and are not intended to provide, nor should they be interpreted as providing any facts regarding, or prediction or forecast of, any environmental risk for any property. Only a Phase I Environmental Site Assessment performed by an environmental professional can provide information regarding the environmental risk for any property. Additionally, the information provided in this Report is not to be construed as legal advice.

Copyright 2010 by Environmental Data Resources, Inc. All rights reserved. Reproduction in any media or format, in whole or in part, of any report or map of Environmental Data Resources, Inc., or its affiliates, is prohibited without prior written permission.

EDR and its logos (including Sanborn and Sanborn Map) are trademarks of Environmental Data Resources, Inc. or its affiliates. All other trademarks used herein are the property of their respective owners.

Certified Sanborn® Map Report Enhancements for 2009

The accompanying Certified Sanborn Map Report reflects a number of enhancements that make it easier for you to review these historical maps. EDR has digitally joined together the more than one million fire insurance maps from the Sanborn Library collection so that your target property is centered, making it easier for you to review adjoining properties. Here is a list of the new features:

- · Your target property is centered on each map. You can quickly locate your target property and view adjoining properties. Plus, adjoining properties are included more often, reducing your need to refer to additional maps.
- · All maps are now displayed at a uniform scale. This makes it easier for you to view changes to the property over time.
- · We've increased coverage by adding thousands of new maps from 40 cities for years 1994-2007.
- · A new Map Key and Sheet Thumbnails let you reference sheet numbers, year and volume of original Sanborn Map panels used for this report.

For more information about the new enhancements to the Certified Sanborn Map Report, contact your EDR representative at 800-352-0050.

Sanborn Sheet Thumbnails

This Certified Sanborn Map Report is based upon the following Sanborn Fire Insurance map sheets.



2006 Source Sheets




Volume 6, Sheet 40



Volume 6, Sheet 54



Volume 6, Sheet 55



Volume 6, Sheet 60



Volume 6, Sheet 61

2005 Source Sheets




Volume 6, Sheet 40



Volume 6, Sheet 54



Volume 6, Sheet 55



Volume 6, Sheet 60



Volume 6, Sheet 61



Volume 6, Sheet 39




Volume 6, Sheet 40



Volume 6, Sheet 54




Volume 6, Sheet 55



Volume 6, Sheet 60



Volume 6, Sheet 61



Volume 6, Sheet 60



Volume 6, Sheet 61



Volume 6, Sheet 39



Volume 6, Sheet 40



Volume 6, Sheet 41



Volume 6, Sheet 54



Volume 6, Sheet 55



Volume 6, Sheet 39



Volume 6, Sheet 40




Volume 6, Sheet 41



Volume 6, Sheet 54



Volume 6, Sheet 55



Volume 6, Sheet 60



Volume 6, Sheet 61



Volume 6, Sheet 39



Volume 6, Sheet 40




Volume 6, Sheet 41



Volume 6, Sheet 54



Volume 6, Sheet 55



Volume 6, Sheet 60



Volume 6, Sheet 61



Volume 6, Sheet 39



Volume 6, Sheet 40




Volume 6, Sheet 41



Volume 6, Sheet 54



Volume 6, Sheet 55



Volume 6, Sheet 60



Volume 6, Sheet 61

1994 Source Sheets Volume 6, Sheet 39









Volume 6, Sheet 40

Volume 6, Sheet 41

Volume 6, Sheet 54

Volume 6, Sheet 55











Volume 6, Sheet 60


Volume 6, Sheet 61

Volume 6, Sheet 40

Volume 6, Sheet 41

Volume 6, Sheet 54







Volume 6, Sheet 55

Volume 6, Sheet 60

Volume 6, Sheet 61












Volume 6, Sheet 39

Volume 6, Sheet 40

Volume 6, Sheet 41

Volume 6, Sheet 54


Volume 6, Sheet 55





Volume 6, Sheet 60

Volume 6, Sheet 61











Volume 6, Sheet 60

Volume 6, Sheet 61

Volume 6, Sheet 39

Volume 6, Sheet 40

Volume 6, Sheet 41





Volume 6, Sheet 54

Volume 6, Sheet 55











Volume 6, Sheet 39

Volume 6, Sheet 40

Volume 6, Sheet 41

Volume 6, Sheet 54

Volume 6, Sheet 55





Volume 6, Sheet 60

Volume 6, Sheet 61












Volume 6, Sheet 39

Volume 6, Sheet 40

Volume 6, Sheet 41

Volume 6, Sheet 54

Volume 6, Sheet 55





Volume 6, Sheet 60

Volume 6, Sheet 61














Volume 6, Sheet 39

Volume 6, Sheet 40

Volume 6, Sheet 41

Volume 6, Sheet 54

Volume 6, Sheet 55



Volume 6, Sheet 60



Volume 6, Sheet 61



Volume 6, Sheet 39



Volume 6, Sheet 40



Volume 6, Sheet 41



Volume 6, Sheet 54



Volume 6, Sheet 55



Volume 6, Sheet 61



Volume 6, Sheet 95



Volume 6, Sheet 118



Volume 6, Sheet 119



Volume 6, Sheet 120



Volume 6, Sheet 121





Volume 6, Sheet 122

Volume 6, Sheet 123

